

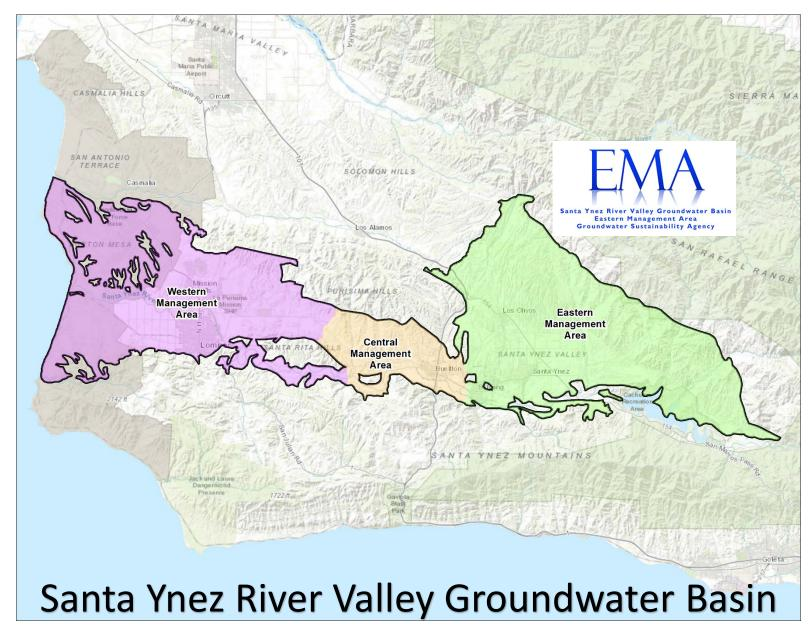
Groundwater Sustainability Plan

Status Update



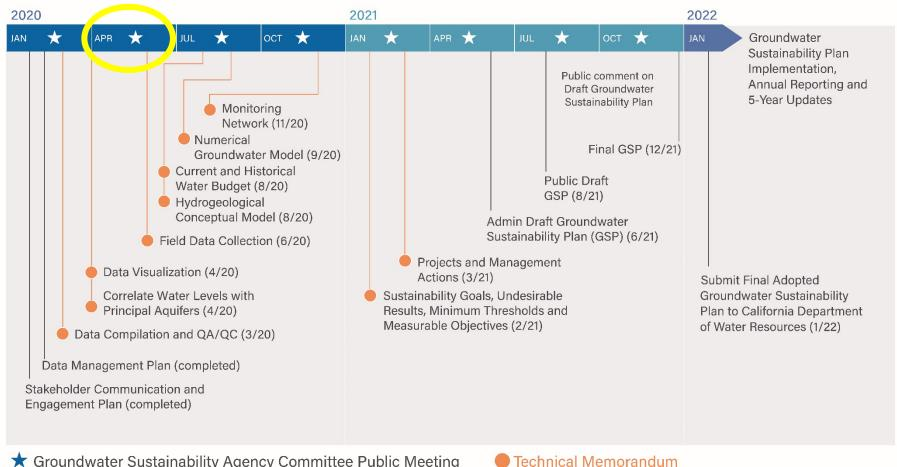








GROUNDWATER SUSTAINABILITY PLAN DEVELOPMENT MILESTONES











Completed

- ✓ Geologic model
- ✓ Data compilation
- ✓ Well elevation survey

Collaboration with WMA and CMA throughout



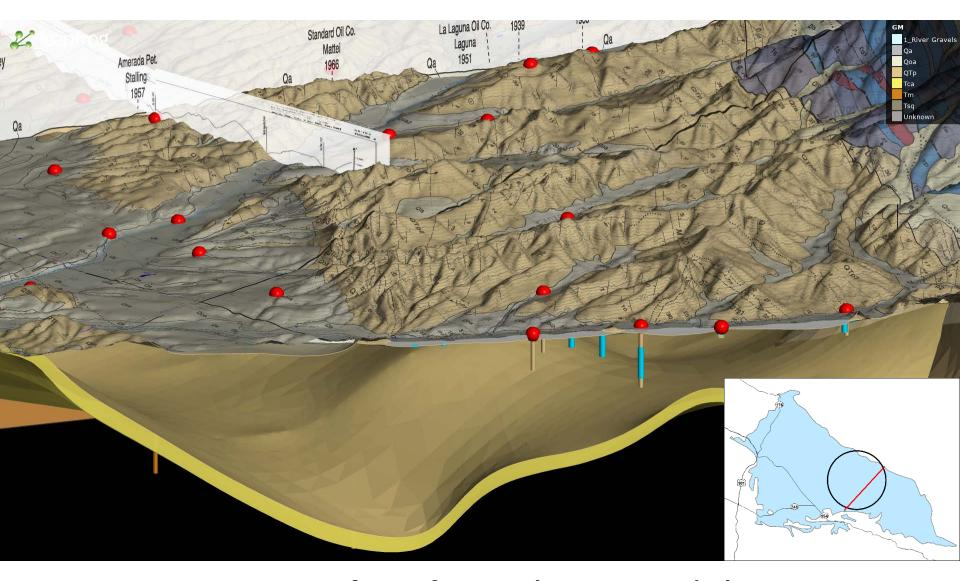


In Progress

Data Management System
Hydrogeologic Conceptual Model
Numerical model
Aquifer testing
Water quality testing
Geophysics



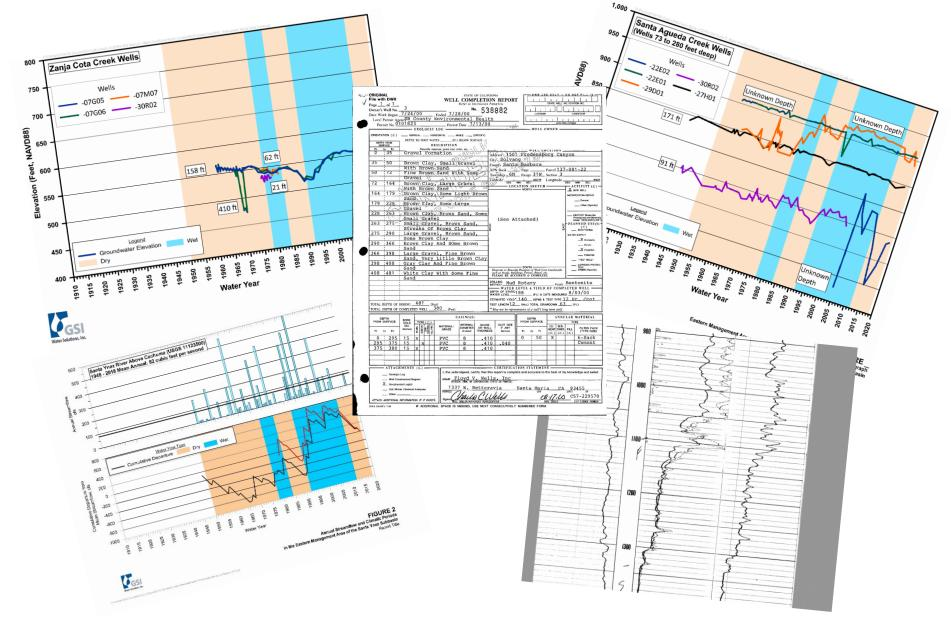




















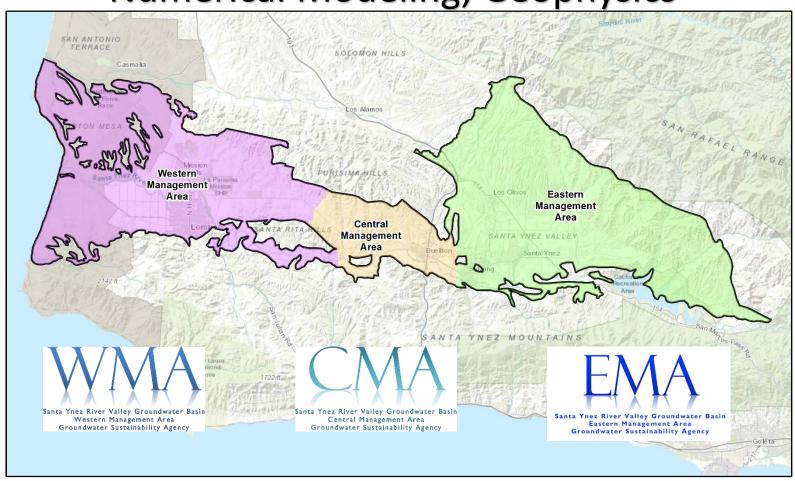








Geology, Hydrogeologic Conceptual Model, Numerical Modeling, Geophysics

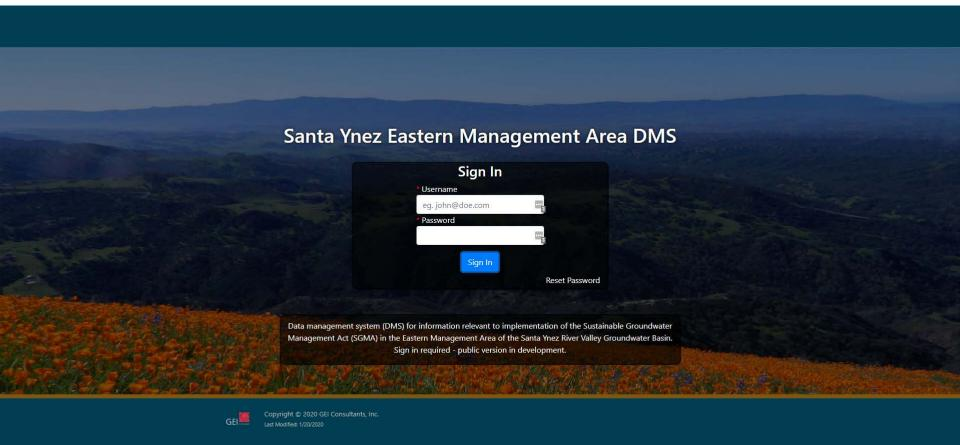










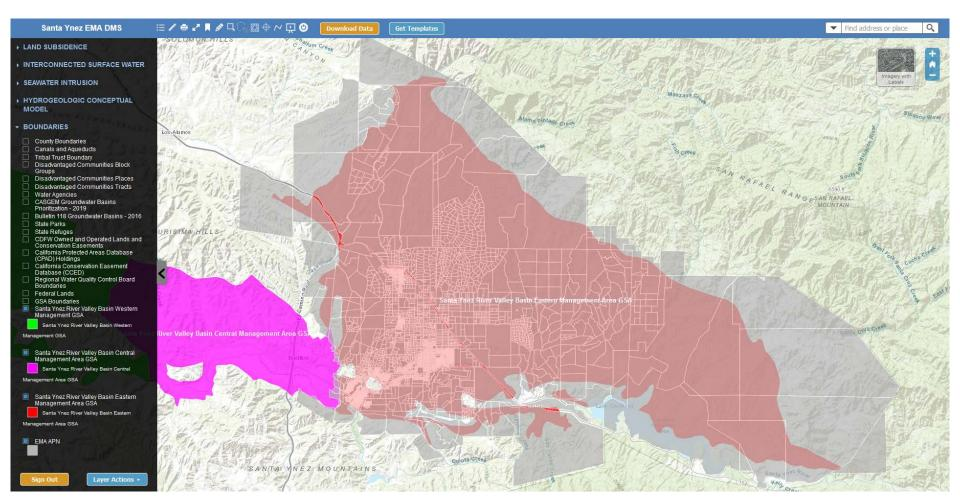


In progress: Data Management System







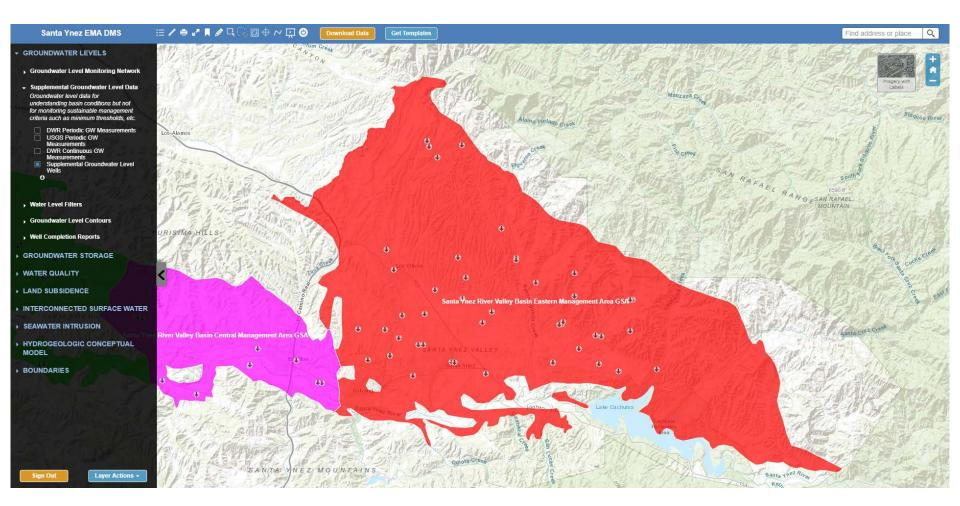








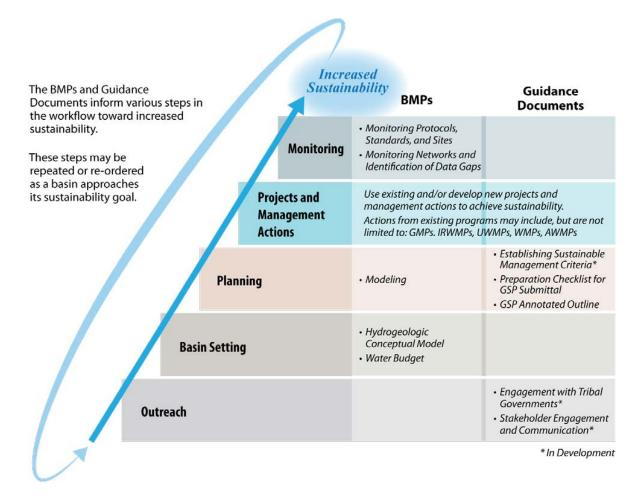




In progress: Data Management System



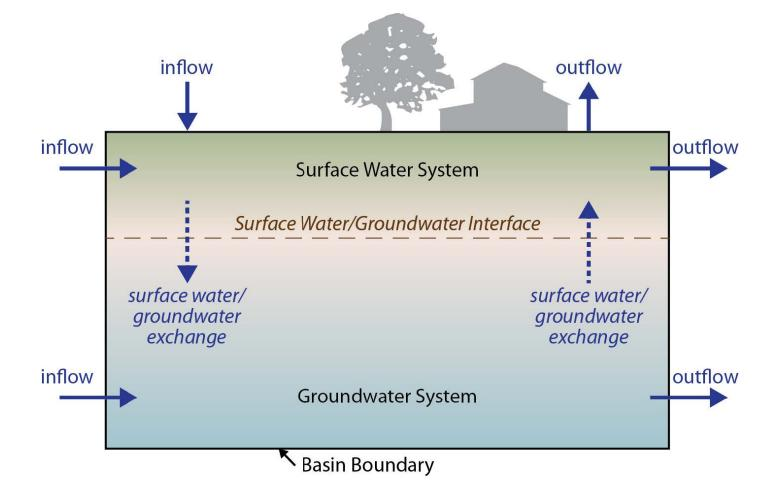




Hydrogeologic Conceptual Model



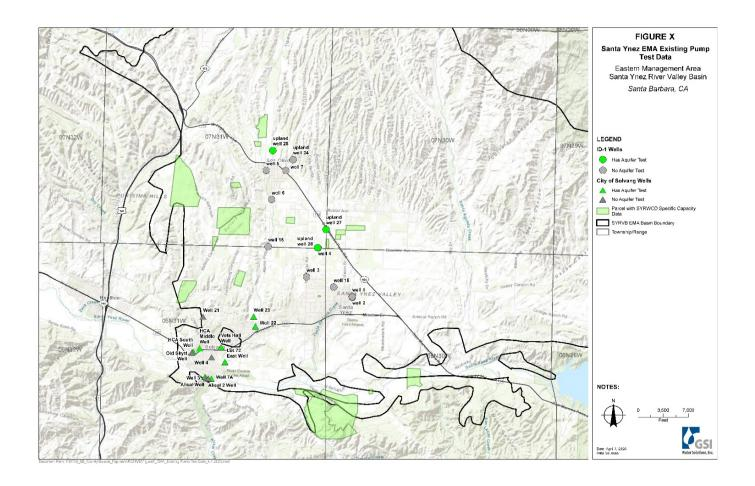




Hydrogeologic Conceptual Model (Water Budget)





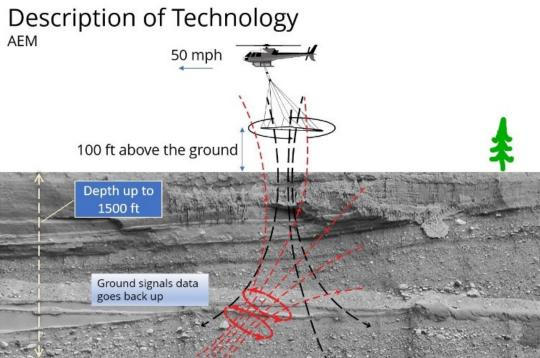


Numerical modeling, Aquifer testing, and water quality testing





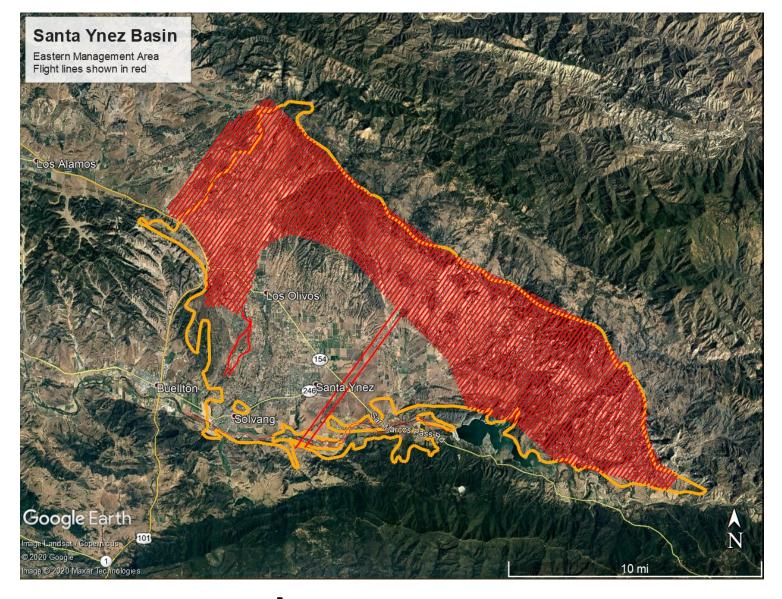




In progress: Geophysics (SkyTEM)



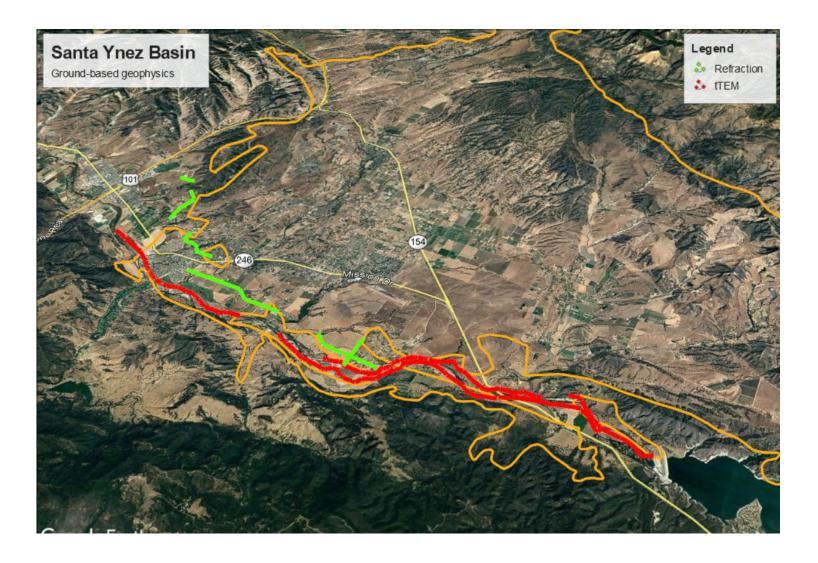




In progress: Geophysics - SkyTEM



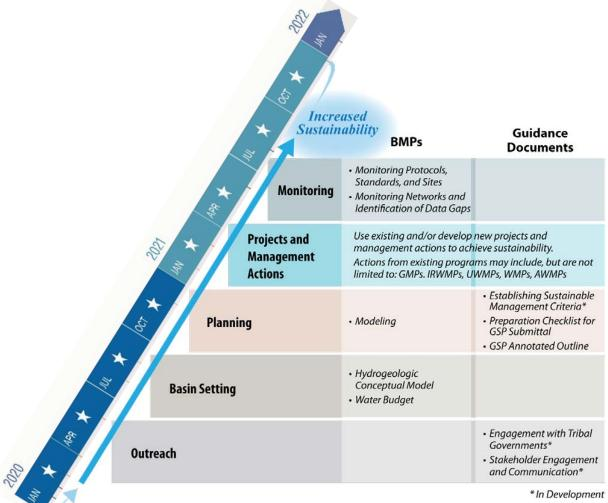




Geophysics - Land-based







Next Steps:

Sustainability Goals and **Management Actions**





GROUNDWATER SUSTAINABILITY PLAN DEVELOPMENT MILESTONES

